COMMITTEE OF THE WHOLE JUNE 2, 2003

SITE DEVELOPMENT FILE DA.03.020 JANE-LOCKE PROPERTIES LTD.

Recommendation

The Commissioner of Planning recommends:

THAT the building elevations for Site Development Application DA.03.020 (Jane-Locke Properties Ltd.) BE APPROVED.

Purpose

On March 27, 2003, the Owner submitted a Site Development Application for a two-storey, 2,644.7m² industrial building, with an ancillary office, on a 1.2 ha lot. The proposed building would complement the existing 3,224.9m² industrial building on the property.

Background - Analysis and Options

The subject lands are located at the southeast corner of Jane Street and Locke Street, being Block 15 on Plan 65M-2601 (20 Caldari Road), in Part of Lot 13, Concession 4, City of Vaughan.

The irregular-shaped building will be constructed to a height of 8m. The building materials consist of white exposed-aggregate pre-cast concrete panels and green tempered glass. The primary façade is located on the west elevation facing Jane Street. It consists of alternating horizontal bands of white pre-cast concrete and green tempered glass. A concrete canopy with concrete columns to a height of 8m, displays face mounted illuminated signage. This façade has an exposed mezzanine floor balcony, with a metal railing and an access door on the south elevation.

The remaining three facades consist of alternating bands of smooth and aggregate pre-cast concrete. The main entrances are located on the north elevation facing Locke Street. Both entrances are surrounded by green tempered glass, with one located beneath the concrete canopy, and the other between a row of first floor windows and two man doors. An additional entrance is located on the south elevation, beneath a 3.7m high concrete canopy. One man door, two loading doors, and two of the four drive-in doors, are located on south elevation, with the remaining two on the east elevation. The loading doors face the existing building and are screened from Caldari Road by a pre-cast concrete wall, to be constructed to a height of 4.2m.

Conclusion

Staff are satisfied with the proposed building elevations. Should the Committee concur, the recommendation in this report can be adopted.

Attachments

- 1. Location Map
- 2. Site Plan
- 3. Building Elevations

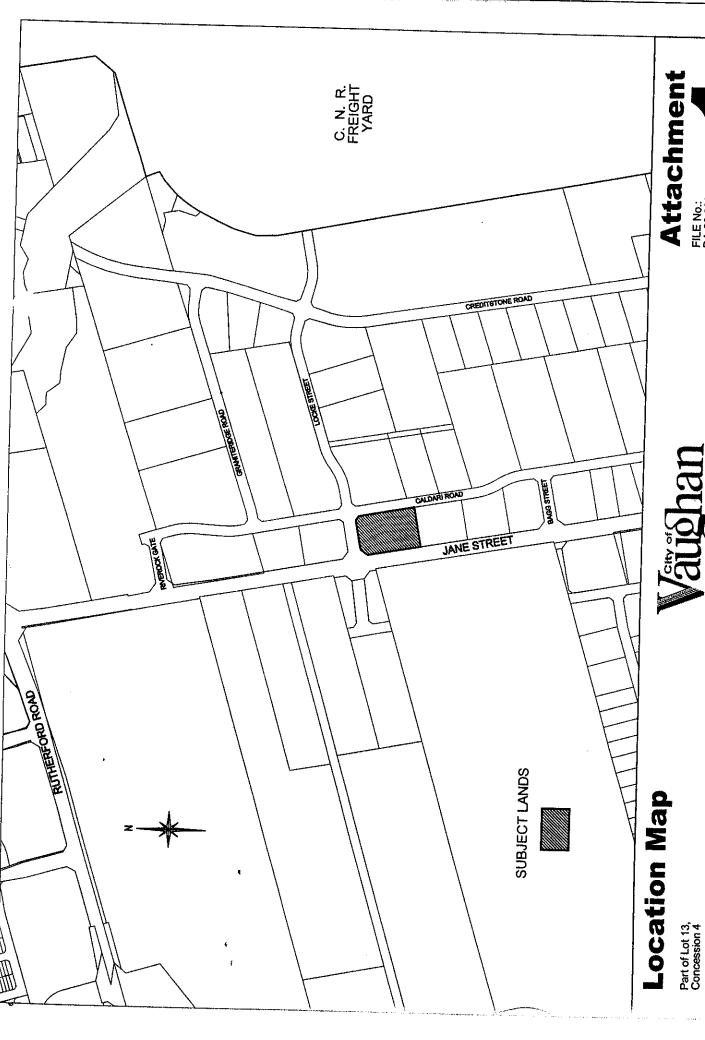
Report prepared by:

Christina Napoli, Planner 1, ext. 8791 Grant A. Uyeyama, Senior Planner, ext. 8635 Marco Ramunno, Manager of Development Planning, ext. 8485 Respectfully submitted,

MICHAEL DeANGELIS Commissioner of Planning JOANNE R. ARBOUR Director of Community Planning

/LG

R:\WORKING\NAPOLI\JANELOCKEELEVATIONS.CW



Attachment

FILE No.: DA.03.020

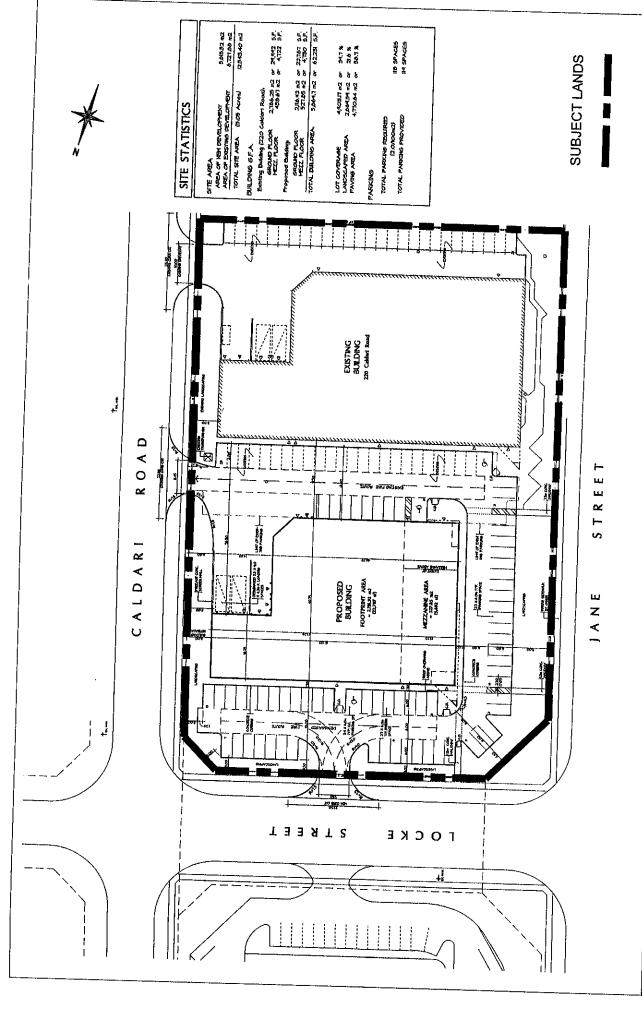
April 2, 2003

Not to Scale

Community Planning Department

*: (DFT) 1 ATTACHMENTS \ DA \ do . D3.020

APPLICANT: JANE - LOCKE PROPERTIES LTD.



Site Plan

Part of Lot 13, Concession 4

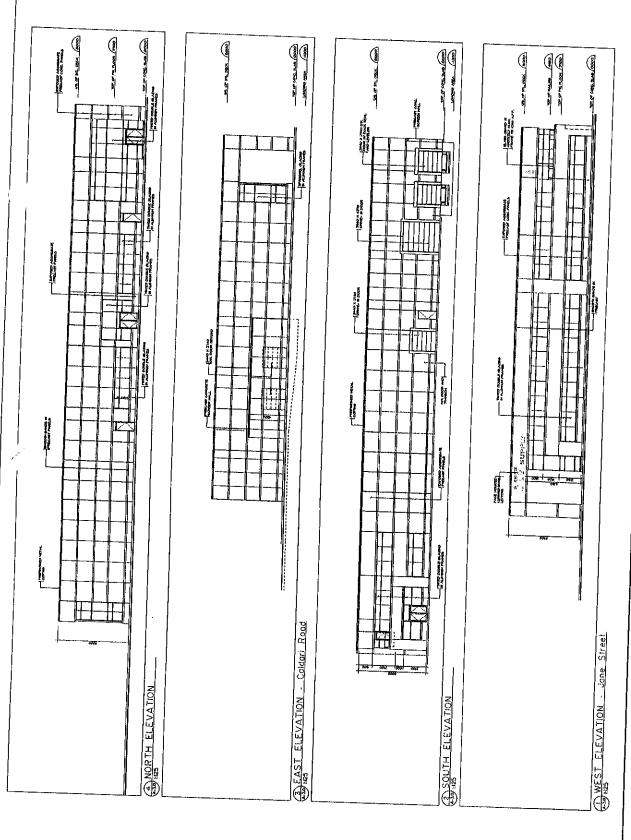
APPLICANT: JANE - LOCKE PROPERTIES LTD.

Community Planning Department

Attachment FILE No.: DA.03.020

April 2, 2003 Not to Scale

N:\DFT\1 ATTACHMENTS\DA\da.03.020



Elevation Plan

Part of Lot 13, Concession 4

APPLICANT: JANE - LOCKE PROPERTIES LTD.



Attachment

FILE No.: DA.03.020

April 2, 2003

Not to Scale

N:\DFT\1 ATTACHMENTS\DA\da.03.020