### **COMMITTEE OF THE WHOLE OCTOBER 18, 2004**

## SITE DEVELOPMENT FILE DA.04.037 CRAFTEX PROPERTY INC.

### Recommendation

The Commissioner of Planning recommends:

THAT the building elevations for Site Development File DA.04.037 (Craftex Property Inc.) BE APPROVED.

### **Purpose**

The Owner has submitted a Site Development Application for a 6,258 m², two-unit employment building, on a 1.37 ha site. The anchor tenant, Busy Bee Tools is a Canadian company that supplies a large variety of tools to wood-working and metal-working industries, and will be located in the northerly unit. The second tenant has yet to be established for the southerly unit.

### **Background - Analysis and Options**

The subject lands are located east of Keele Street, on the north side of Great Gulf Drive, through to Highway #407 (130 Great Gulf Drive), in Part of Lot 3, Concession 3, City of Vaughan.

The subject lands are designated "Prestige Area" by OPA #450 (Employment Area Plan), which accommodates a wide range of industrial, office, business and civic uses. The lands are zoned EM1 Prestige Employment Area Zone by By-law 1-88, subject to Exception 9(1103), which permits multi-unit employment buildings. The proposed development conforms and complies with the Official Plan and Zoning By-law, respectively.

The rectangular-shaped building is proposed to be constructed with a flat roof to a height of 9.65m. Roof-top units screen the mechanical equipment from street view. The building materials consist of white ribbed precast panels with horizontal smooth bands for the plant, and white smooth precast panels and a significant glass component for the Busy Bee office/showroom located at the northwest corner of the building. Corporate signage for Busy Bee will be located on the west elevation of the office, and on the north elevation of the plant. A glass feature is also provided on the southwest corner of the building to provide architectural treatment along Great Gulf Drive. Alterations to the southerly unit may occur to facilitate an office component and signage, once a tenant is found. A drive-in door is located on the west elevation, with 2 drive-in doors and 7 loading docks located along the east façade, and screened by the 14 m wide landscaped buffer adjacent to Highway #407.

### Relationship to Vaughan Vision 2007

This staff report is consistent with Vaughan Vision 2007, which encourages managed growth through the implementation of OPA #450.

### **Conclusion**

Staff are satisfied with the proposed building elevations. Should the Committee concur, the recommendation in this report can be adopted.

### **Attachments**

- 1. Location Map
- 2. Site Plan
- 3. Elevations

### Report prepared by:

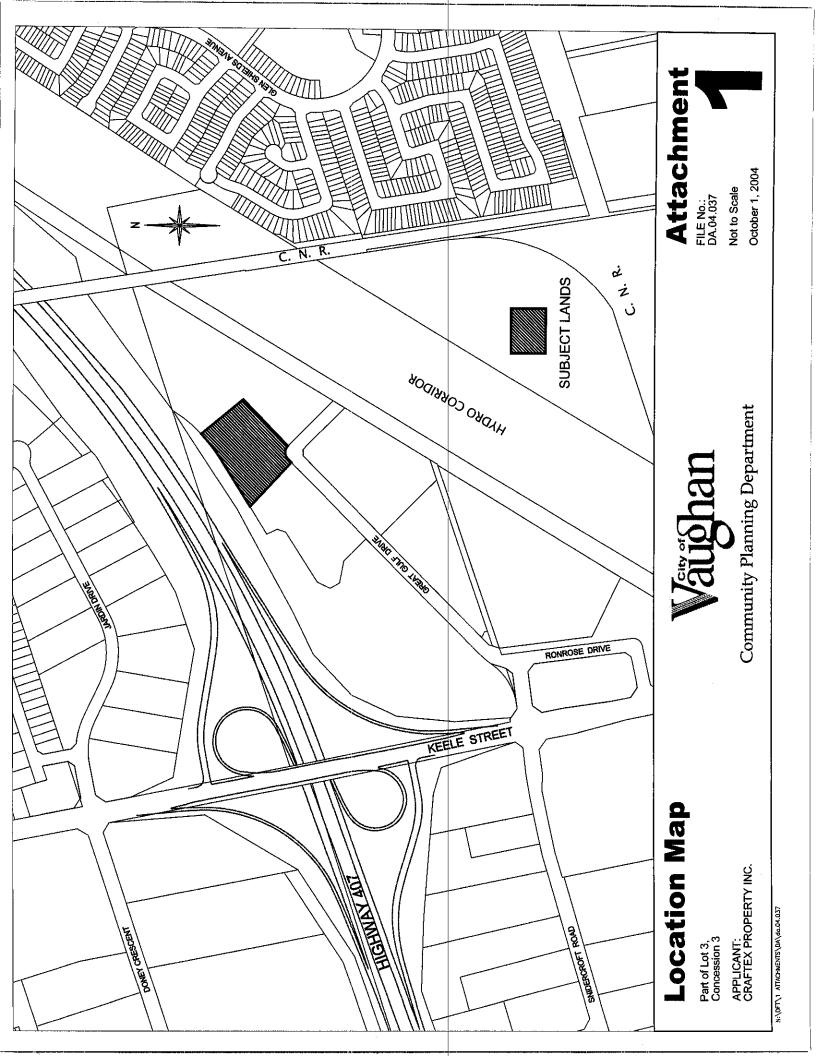
Andrea Egizii, Planner 1, ext.8215 Grant Uyeyama, Manager of Development Planning, ext.8635

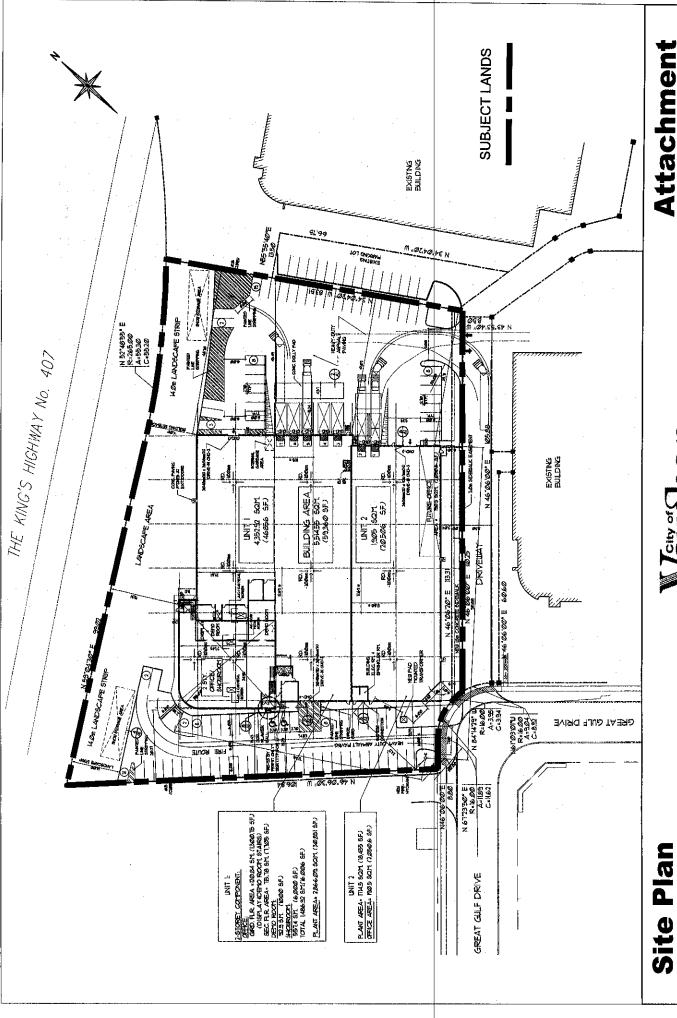
Respectfully submitted,

JOHN ZIPAY Commissioner of Planning MARCO RAMUNNO Director of Development Planning

/CM

R:\SER\WORKING\EGIZIIA\CRAFTEX.DA.04.037.CW.doc





Community Planning Department

**Attachment** FILE No.: DA.04.037

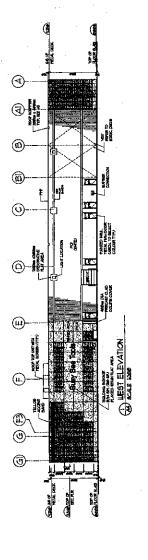
Not to Scale

October 1, 2004

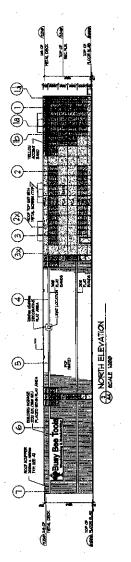
NE\DFT\1 ATTACHMENTS\DA\da.04.037

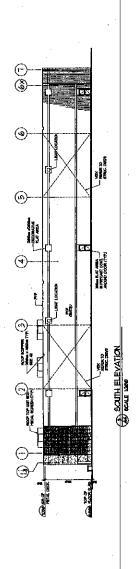
APPLICANT: CRAFTEX PROPERTY INC.

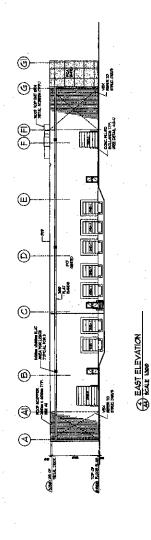
Part of Lot 3, Concession 3











# **Elevation Plan**

Part of Lot 3, Concession 3

APPLICANT: CRAFTEX PROPERTY INC.

Community Planning Department

## Attachment FILE No.: DA.04.037

October 1, 2004 Not to Scale