COMMITTEE OF THE WHOLE JUNE 20, 2005

SITE DEVELOPMENT FILE DA.05.003 GANZ REALTY LIMITED

Recommendation

The Commissioner of Planning recommends:

THAT the building elevations for Site Development File DA.05.003 (Ganz Realty Limited) BE APPROVED.

Economic Impact

There are no requirements for new funding associated with this report. The proposed development will add new assessment to the local tax base.

Purpose

The Owner has submitted a Site Development Application to permit 5 employment use buildings on an 8.76ha site, as shown on Attachment #2, with the following floor areas:

Building "A" (industrial building):	2,626.40m ²
Building "B" (17-unit industrial building):	8,467.35m ²
Building "C" (14-unit industrial building):	5,833.80m ²
Building "D" (industrial building):	10,084.50m ²
Building "E" (multi-unit industrial building):	7,576.15m ²

Total Floor Area: 34,588.20m²

This report addresses the building elevations for the 5 buildings, as shown on Attachments #3 and #4.

Background - Analysis and Options

The subject lands shown on Attachment #1 are located on the south side of Regional Road 7, between Highway 427 and Roybridge Gate, in Lot 5, Concession 9, City of Vaughan.

The subject lands are designated "Prestige Area" and "Centre" by OPA #450 (Employment Area Plan), and zoned EM1 Prestige Employment Area Zone by By-law 1-88. The subject lands are located within the Vaughan West Corporate Business Park Block Plan. The proposed site development conforms and complies with the Official Plan and Zoning By-law, respectively.

Building "A" (Attachment #3)

The rectangular-shaped building is to be constructed to a height of 8.8m and has frontage on both Highway 427 and Regional Road 7. The north elevation faces Regional Road 7, and utilizes building materials consisting of two types of pre-cast wall paneling being buff-coloured exposed aggregate paneling, with buff coloured light sandblasted paneling and blue vision glass and blue spandrel glass. The west elevation faces Highway 427, and has the same characteristics. The south elevation is similar to the north elevation and both elevations include a double door entry. The east elevation faces internally into the site and is comprised primarily of buff-coloured exposed aggregate pre-cast paneling and buff-coloured light sandblasted pre-cast paneling with blue spandrel glazing at the corners, and four angled loading dock doors.

Building "B" (Attachment #3)

The rectangular-shaped, multi-unit building is to be constructed to a height of 8.8m, and has frontage on Regional Road 7. The north elevation faces Regional Road 7, and utilizes building materials consisting of pre-cast buff coloured exposed aggregate panels and buff-coloured light sandblasted paneling, with blue-coloured spandrel glass and blue vision glass. This elevation includes seven double-door openings that are accentuated by using a pre-cast wall with an arch that surrounds glass paneling on all sides of the doors. The east and west elevations both face internally to the site. The east elevation has two double-door openings that are accentuated similar to the north elevation. The west elevation is comprised primarily of buff-coloured light sandblasted pre-cast panels with a row of blue spandrel glazing at the northwest corner, and also includes a drive-in door. The south elevation faces Building "D", and comprises a mix of both precast wall paneling types, without any glass, and includes ten angled loading dock doors and one drive-in door.

Building "C" (Attachment #3)

The rectangular-shaped, multi-unit building is to be constructed to a height of 8.8m, and has frontage on Regional Road 7. The north elevation faces Regional Road 7, and utilizes building materials consisting of pre-cast buff-coloured exposed aggregate panels and buff-coloured light sandblasted paneling, with blue-coloured spandrel glass and blue vision glass. This elevation includes four double-door openings that have been accentuated by using a pre-cast wall with an arch that surrounds glass paneling on all sides of the doors. The east elevation faces lands that will comprise phase 2 of this development (future service commercial), and includes 2 double-door openings that are accentuated by using an arching pre-cast wall around glass paneling. The west elevation is comprised primarily of the buff-coloured light sandblasted pre-cast panels with a row of blue spandrel glazing at the northwest corner, and includes a drive-in door. The south elevation faces Building "E" and comprises a mix of both pre-cast wall paneling, without any glass, and includes seven angled loading dock doors and one drive-in door.

Building "D" (Attachment #4)

The rectangular-shaped building is to be constructed to a height of 9.8m and has frontage on Royal Group Court (a private road). The south elevation faces Royal Group Court and utilizes building materials consisting of pre-cast buff-coloured exposed aggregate panels and buff-coloured light sandblasted paneling, with blue-coloured spandrel glass and blue vision glass, and includes three double-door openings. The east and west elevations both face internally to the site and are comprised of the two types of pre-cast wall paneling with spandrel glass at the corners with exception of the northeast corner, which has a sandblast finish. The north elevation faces Building "B", and comprises a mix of both pre-cast wall paneling, with a single column of glass at the northwest corner. This elevation includes thirteen angled loading dock doors.

Building "E" (Attachment #4)

The rectangular-shaped, multi-unit building is to be constructed to a height of 9.8m and has frontage on Royal Group Court. The south elevation faces Royal Group Court and utilizes building materials consisting of pre-cast buff-coloured exposed aggregate panels and buff-coloured light sandblasted paneling, with blue-coloured spandrel glass and blue vision glass, and includes two double-door openings. The west elevation faces internally to the site and is predominantly comprised of the two types of pre-cast wall paneling with a column of blue spandrel glass at the southwest corner. The east elevation faces lands that will comprise phase 2 of this development (future service commercial), and is comprised of the two predominant types of pre-cast wall paneling with a column of blue spandrel glass at each corner. The north elevation faces Building "C", and comprises a mix of both pre-cast wall paneling, with a single column of spandrel glass at the northeast corner. This elevation includes eight angled loading dock doors.

The elevations proposed for each of the five buildings indicate the use of a 1.0m high parapet wall around the perimeter of the buildings in order to screen the roof-top mechanical units. Planning Staff will work with the applicant to confirm that all roof-top mechanical units are appropriately screened. The elevations provided do not include wall signage and, must comply with the Sign By-law upon application of a Building Permit at a later date.

Relationship to Vaughan Vision 2007

This report is consistent with Vaughan Vision 2007, particularly priority "A-5," "Plan and Manage Growth."

Conclusion

Staff are satisfied with the proposed elevations for the five industrial buildings.

Attachments

- 1. Location Map
- 2. Site Plan
- 3. Elevation Plan (Buildings "A", "B" & "C")
- 4. Elevation Plan (Buildings "D" & "E")

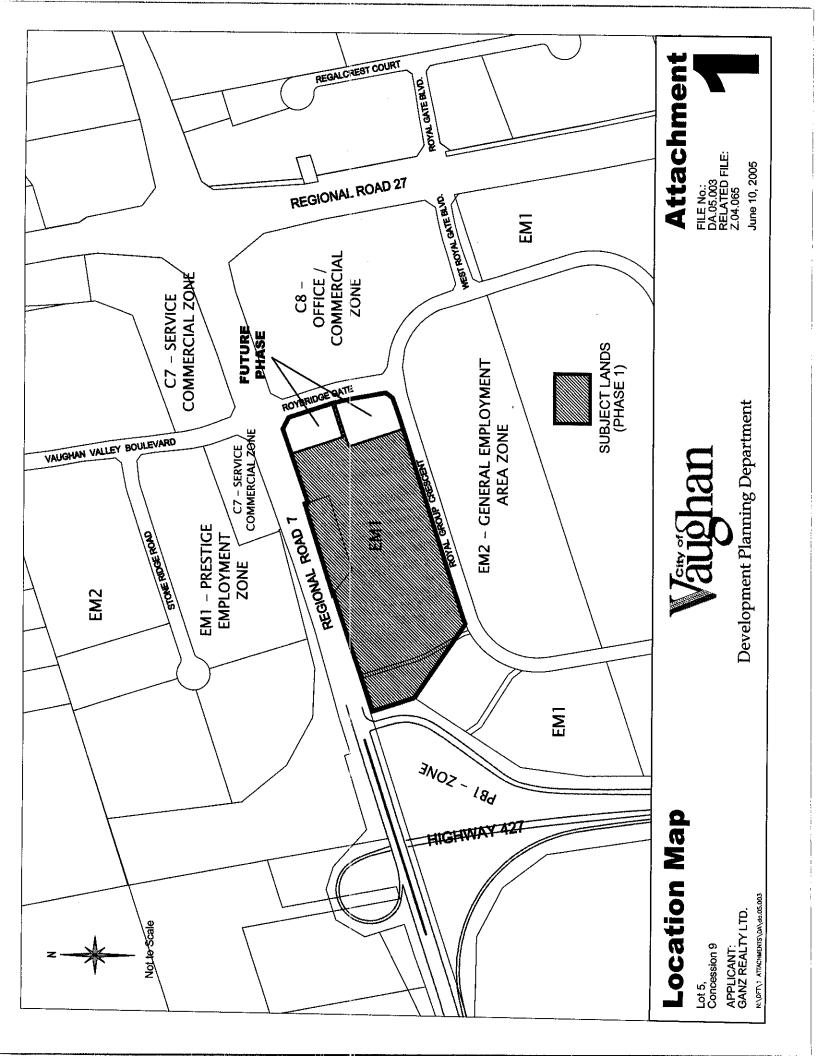
Report prepared by:

Clement Messere, Planner, ext. 8791 Arto Tikiryan, Senior Planner, ext.8212 Grant Uyeyama, Manager of Development Planning, ext. 8635

Respectfully submitted.

JOHN ZIPAY Commissioner of Planning MARCO RAMUNNO Director of Development Planning

/CM



яннянйныминийнийниннийньы кальнацийнийн ROTAL GROUP COURT **REGIONAL ROAD 7** 400 AMH

SUBJECT LANDS (Phase 1)

Attachment

Not to Scale

FILE No.: DA.05.003 RELATED FILE: Z.04.065

June 13, 2005

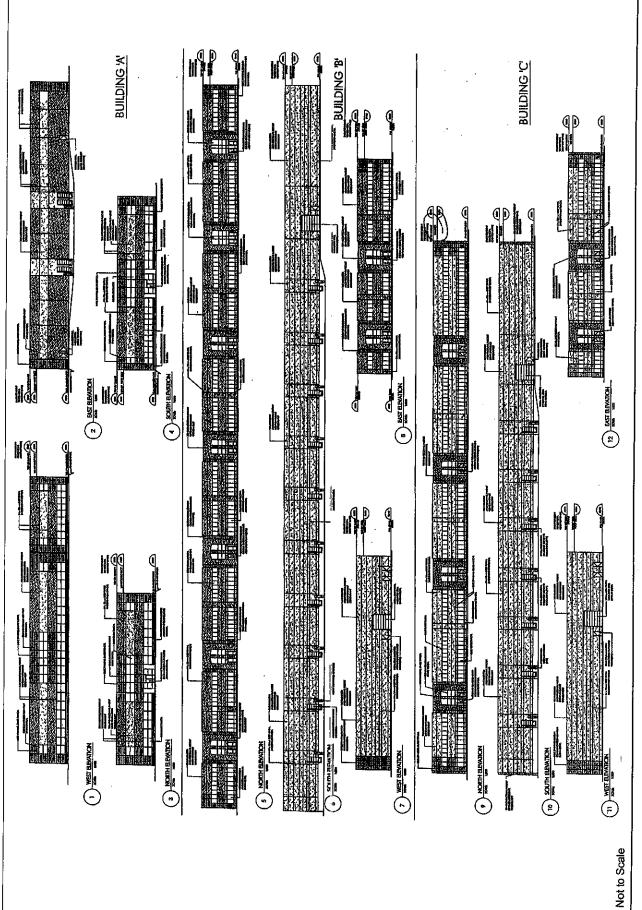
APPLICANT: GANZ REALTY LTD.

N:\DFT\1 ATTACHMENTS\DA\do.05.003

Development Planning Department

Site Plan

Lot 5, Concession 9



Attachment FILE No.: DA.05.003 RELATED FILE: Z.04.065

June 10, 2005

Development Planning Department


N:\DFT\1 ATTACHMENTS\DA\da.05.003

APPLICANT: GANZ REALTY LTD.

Lot 5, Concession 9

Buildings A, B, &

Elevations



BUILDING E

Development Planning Department

Attachment FILE No.: DA.05.003 RELATED FILE: Z.04.065

June 10, 2005

N:\DFT\1 ATTACHMENTS\DA\da.05.003 APPLICANT: GANZ REALTY LTD.

Lot 5, Concession 9

Buildings D & E

Elevations

Not to Scale